







Basic Terrain Generation

PA199 Advanced Game Design

Lecture 7 Terrain Generation

> Dr. Fotis Liarokapis 06th April 2016



\triangle



(Δ)

Terrain Data

- Terrain data relates to the 3D configuration of the surface of the Earth
- · Map data refers to data located on the surface of the Earth (2D)
- · The geometry of a terrain is modeled as a 2 1/2-dimensional surface



Terrain Models

- Global terrain model
 - Defined by a single function interpolating all data
- Local terrain models
 - Defined on a partition of the domain into patches
 - They represent the terrain by means of a different function on each of the regions in which the domain is subdivided
- · In general it is very difficult to find a single function that interpolates all available data
 - Usually local models are used



(Δ)



Mathematical Terrain Models

- A topographic surface or terrain can be mathematically modeled by the image of a real bi-variate function: $z = \phi(x, y)$
- Defined over a domain D such that D ⊆ 92²
- The pair $T=(D, \phi)$ is called a mathematical terrain model

Uni-dimensional profile of a mathematical terrain model




Digital Terrain Models Video



Digital Elevation Models (DEMs)

- DEM is set of regularly or irregularly spaced height values
 - -Terrain elevation data
- No other information



DEM Video



HCI

Elevation Data Acquisition

- Elevation data can be acquired through:
 - Sampling technologies
 - i.e. on-site measurements or remote sensing techniques
 - Digitisation of existing contour maps
- Elevation data can be scattered (irregularly distributed) or form a regular grid
- The set of non-crossing lines can form a collection of polygonal chains



 (Δ)

UK DEM Data Sources



http://www.ordnancesurvey.co.uk/

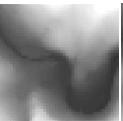
Ordnance Survey:

-Landform Panorama

- Source scale: 1:50,000 • Resolution: 50m
- Vertical accuracy: ±3m
- -Landform Profile
 - Source scale: 1:10,000
 - Resolution: 10m
 - Vertical accuracy: ±0.3m



Comparison






Landform Panorama Landform Profile



Light Detection And Ranging (LIDAR)

- LIDAR is a remote sensing technology that measures distance by illuminating a target with a laser and analyzing the reflected light
 - Uses ultraviolet, visible or near infrared light to image objects
 - -Can target a wide range of materials
 - i.e. non-metallic objects, rocks, rain, chemical compounds, aerosols, clouds, single molecules





HCI

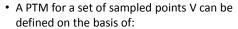
DTM Types

- Polyhedral terrain models
- · Gridded elevation models
- · Contour maps



HCI

Polyhedral Terrain Models (PTM)



- A partition of the domain D into polygonal regions having their vertices at points in V
- A function f that is linear over each region of the partition
 - The image of f over each polygonal region is a planar patch to guarantee continuity of the surface along the common edges



PTM Properties

- Can be used for any type of sampled pointset
 - Regularly and irregularly distributed
- Can adapt to the irregularity of terrains
- Represent continuous surfaces

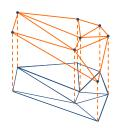


Triangulated Irregular Networks (TINs)




 (Δ)

- TINs are the most commonly used PTMs
 - Each polygon of the domain partition is a triangle





TINs Example






Example of a TIN based on irregularly distributed data



HCI

TINs for Regular Data

 Regular sampling is enough in areas where the terrain elevation is more or less constant





TINs Properties

- They guarantee the existence of a planar patch for each region (triangle) of the domain subdivision (three points define a plane)
 - The resulting surface interpolates all elevation data
- The most commonly used triangulations are Delaunay triangulations

TIN Video



HCI

Why Delaunay Triangulations

- They generate the most equiangular triangles in the domain subdivision
 - -Thus minimising numerical problems
 - e.g. Point location
- Their Dual is a Voronoi diagram
- Therefore, some proximity queries can be solved efficiently

 (Δ)

 \triangle

Why Delaunay Triangulations.

- It has been proven that they generate the best surface approximation independently of the z values
 - -In terms of roughness
- Several efficient algorithms to calculate them exist!



 (Δ)



Delaunay Triangulations

- Intuitively: given a set V of points, among all the triangulations that can be generated with the points of V, the Delaunay triangulation is the one in which triangles are as much equiangular as possible
 - Delaunay triangulations tend to avoid long and thin triangles





 (Δ)

Voronoi Diagrams

Given a set V of points in the plane, the Voronoi Diagram for V is the partition of the plane into polygons such that each polygon contains one point p of V and is composed of all points in the plane that are closer to p than to any other point of V









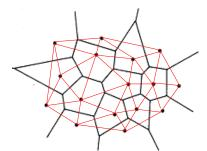
Voronoi Diagrams.



- The straight-line dual of the Voronoi diagram of V is a Delaunay triangulation of V
- Dual
 - Obtained by replacing each polygon with a point and each point with a polygon
- Connect all pairs of points contained in Voronoi cells that share an edge



Voronoi Diagrams Example



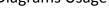


Voronoi Diagrams Example





Voronoi Diagrams Usage

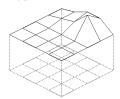


- Used as underlying structures to solve proximity problems:
 - Nearest neighbor
 - What is the point of V nearest to P?
 - -K-nearest neighbors
 - What are the k points of V nearest to P?



Gridded Elevation Models

 A Gridded Elevation Model is defined on the basis of a domain partition into regular polygons





Regular Square Grids (RSGs)

- The most commonly used gridded elevation models are Regular Square Grids (RSGs)
 - Where each polygon in the domain partition is a square
- The function defined on each square can be a bilinear function <u>interpolating</u> all <u>four</u> <u>elevation</u> points corresponding to the vertices of the square

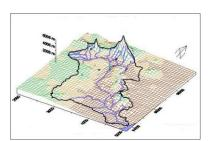


 (Δ)





RSG Example





HCI



RSG Stepped Model

- Alternatively, a constant function can be associated with each square (i.e., a constant elevation value)
- This is called a stepped model
 - It presents discontinuity steps along the edges of the squares







TINs vs RSGs

- Both models support automated terrain analysis operations
 - RSGs are based on regular data distribution
 - TINs can be based both on regular and irregular data distribution
- Irregular data distribution allows to adapt to the "variability" of the terrain relief
 - More appropriate and flexible representation of the topographic surface

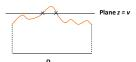


Digital Contours



- Given a sequence { v0, ..., vn } of real values, a digital contour map of a mathematical terrain model (D, ϕ) is an approximation of the set of contour lines
- $\{(x,y) \in D, \varphi(x,y) = vi\}$ i = 0, ..., n

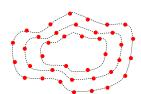






Digital Contour Maps

Contours are usually available as sequences of points





Digital Contour Maps .



- A line interporlating points of a contour can be obtained in different ways
- Typical examples
 - Polygonal chains
 - -Lines described by higher order equations



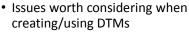


Digital Contour Maps Properties

- They are easily drawn on paper
- They are very intuitive for humans
- They are not good for complex automated terrain analysis



Problems with DEMs



- -Quality of data used to generate DEM
- -Interpolation technique
- -Give rise to errors in surface such as:
- -Sloping lakes and rivers flowing uphill
- -Local minima
- -Stepped appearance
- -etc



Example Applications

- Visualisation
 - -Terrain and other 3D surfaces
- · Visibility analysis
 - Intervisibility matrices and viewsheds
- Hydrological modeling
 - Catchment modeling and flow models
- Engineering
 - -Cut & fill, profiles, etc



(A)

 (Δ)


Terrain Visualisation


 (Δ)

- · Analytical hillshading
- Orthographic views
 - Any azimuth, altitude, view distance/point
 - Surface drapes (point, line and area data)
- · Animated 'fly-through'
- · What if? modeling
 - Photorealism
 - Photomontage
 - CAD

DEM

Examples of Hillshading and Orthographic Projection









Example Surface Drape







8







Fractal Terrain Generation





Terrain Map

- Height Map: z = f(x, y)
 - x and y are sampled on a 2D integer grid
- Real data
 - Satellite, Elevation maps (previous lecture)
- Synthetic
 - Texture map, Noise functions



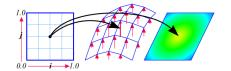


HCI

Terrain Map.



• Connect samples into a mesh





Fake Terrain

- Generate the height-field
- Random process
 - This can be controlled
- Reflects 'realistic' terrain in some way

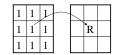


HCI

Random Terrain



- Simple:
 - Terrain (x,y) = rand (MAX_HEIGHT)
 - Results in random noise
- Next step:
 - Smooth the terrain generated above
 - Finite Impulse Response (FIR) filter:



Procedural Modeling With Fractals

- · Procedural Modeling
 - Compute geometry "on-the-fly"
- Fractals
 - Model Natural Phenomena Self Similarity
 - Mountains, fire, clouds, etc
 - -Scales to infinity
 - Add or "make up" natural looking details with mathematical tools

Fractals - A Definition

 A geometrically complex object, the complexity of which arises through the repetition of some shape over a range of scales



A hybrid multifractal made from Worley's Voronoi distance basis

-Sufficient definition for describing terrains

Fractals in Nature

- · Fractals are common in:
 - Mountains, clouds, trees, turbulence, circulatory systems in plants and animals
- · Wide variety of other phenomena such as:
 - Noise in transistors
 - Fluctuations in river fluxes





Fractal Geometry

- · Fractal geometry is very powerful!
 - But not sufficient for describing the complex forms found in Nature
- · Mathematics are simple
 - -Based on the Euclidean geometry of lines, planes, spheres and cones
- Fractal geometry has very little use in describing man-made objects



Fractal Properties


- · Two properties:
 - Self-similarity
 - Fractal Dimension



Self-Similarity











 (Δ)

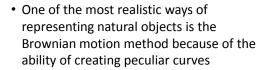


Fractal Dimension

- Euclidean dimensions
 - -1, 2, 3, 4, ...
- Fractal
 - 1.2342, 2.7656
- Measure of detail or roughness of a fractal
 D = (In N)/(In 1/s)

\bigcirc

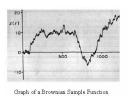
Brownian Motion



- Brownian method has been used to describe the chaotic and random manner in which a particle moves in a fluid
 - -Application in terrains

HCI

Brownian Motion Examples

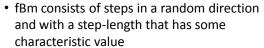






 (Δ)

Fractional Brownian motion (fBm)



- -Also known as the Random Walk Process
- Hence the random walk process
- A key feature to fBm is that if you zoom in on any part of the function you will produce a similar random walk in the zoomed in part



Differences

- The main difference between fBm and regular Brownian motion is that while the increments in Brownian Motion are independent they are dependent in fBm
 - This dependence means that if there is an increasing pattern in the previous steps, then it is likely that the current step will be increasing as well



 \triangle

HCI







Terrain using fBm Noise

- A simple approach is to generate a heightmap using fBm noise
 - Results look ok but not very realistic
 - Since fBm is homogeneous and isotropic







(A)

Midpoint Displacement 1D

- Type of polygon subdivision algorithm, also a fractal function
- Created to simulate tectonic uplift of mountain ranges
- One of its main input parameters is the roughness constant r



Midpoint Displacement 1D.

Displace the midpoint of the line by some random value between (-d, d)


Now reduce the range of your random function depending on r by d* = pow(2, -r)

Again displace the midpoint of all the line segments and reduce your Random function's range



Midpoint Displacement 1D ..







Diamond - Square Algorithm


- Also called the cloud fractal, plasma fractal or random midpoint displacement
- The 2D version of the original Midpoint displacement algorithm
 - Therefore it also has a roughness constant
- The algorithm works best if it is run on square grids of width 2ⁿ
 - This ensures that the rectangle size will have an integer value at each iteration



 (Δ)

Diamond - Square Algorithm Example








(A)

 (Δ)

Diamond - Square Algorithm Methodology

- Algorithm starts with a 2 x 2 grid
- The heights at the corners can be set to either:
 - Zero, a random value or some predefined value

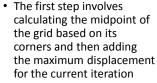


(A)

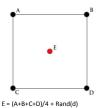
 (Δ)

 (Δ)

Diamond - Square Algorithm Methodology .



- Called the Diamond step
- Because if you render this terrain you will see four diamond shapes



Rand(d) can generate random

values between -d and +d

First Step: Diamond Step

- The first step involves:
 - Calculating the midpoint of the grid based on its corners and then
 - Adding the maximum displacement for the current iteration



E = (A+B+C+D)/4 + Rand(d)

Rand(d) can generate random values between -d and +d

Second Step: Square Step

- Calculate the midpoints of the edges between the corners
- Since the first iteration is complete, now d is reduced by:
 - -d *= pow(2, -r)
 - where r is the roughness constant

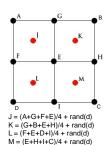


wrapping G = (A+B+E+E)/4 + rand(d) H = (B+D+E+E)/4 + rand(d) I = (D+C+E+E)/4 + rand(d) F = (A+C+E+E)/4 + rand(d)

Non-wrapping G = (A+B+E)/3 +rand(d) same for H,I,F

Third Step: Second Iteration

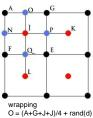
- Start the second iteration
- Again perform the diamond step



Remember this d is smaller than the one in the first iteration

Fourth Step: Square Step

- Do the square step and continue subdividing
 - Until you reach the desired level of detail



$$\begin{split} O &= (A+G+J+J)/4 + rand(d) \\ P &= (J+G+K+E)/4 + rand(d) \\ Q &= (J+E+L+F)/4 + rand(d) \\ N &= (A+F+J+J)/4 + rand(d) \\ Non-wrapping \end{split}$$

Non-wrapping O = (A+G+J)/3 + rand(d) N = (A+F+J)/3 + rand(d)





Diamond - Square Algorithm Summary

- While length of square sides > 0
 - Pass through the whole array and apply the diamond step for each square
 - Pass through the whole array and apply the square step for each diamond
 - Reduce the range of the random displacement



Smoothness of Terrain



 Lorentz and Gaussian distributions for the height array can control the smoothness of the terrain

$$height = y = (random\ number) \times \frac{D^2/8}{(x - x_o)^2 + (z - z_o)^2 + D^2/8}$$

- where (x_0, z_0) is the position of the peak and D^2 is the length of the square
- The value of the width affects the smoothness of the terrain
 - By decreasing the width of the bell-shaped distribution the terrain becomes steeper



\bigcirc

Outer Boundaries

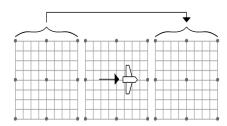


- -Large terrain
 - The user would never reach the outer boundary
- -Loop the old terrain
 - When the user reaches a boundary the user reenters the map on the opposite side
- Infinite terrain
 - When the user reaches a boundary an extension to the map is added



Loop the Old Terrain





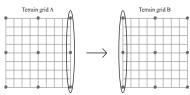
Upon reaching the right side of the landscape, a tile of terrain is move





Infinite Terrain

Upon reaching the right side of terrain grid A, the values of the far-right points are copied to the far left points of terrain grid B



The other points of terrain grid B are then calculated via randomization and mid-point displacement, as done for grid A



OpenGL Fractal Terrain Video





Other Techniques

- Cracked terrains for dry lakes and riverbeds
- Throw random points onto the plane
- Construct the Voronoi diagram and use the graph to etch into the terrain



 (Δ)

Cracked Terrains








Multifractals

- A better choice would be to use Multifractals
 Proposed by Kenton Musgrave
- These are fractals whose dimension/roughness varies with location






(A)

Multifractal Code Example







Other Multifractals


- · Hybrid multifractals
 - Called hybrid because they are both additive and multiplicative multifractals
- Ridged multifractals
 - Similar to Perlin's turbulence noise
 - They calculate 1-abs(noise) so that the resulting "canyons" from abs(noise) become high ridges



 \triangle

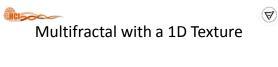
Other Multifractal Examples








Ridged multifractal terrains : taken from Texturing and Modeling: A Procedural Approach pg 518 (left) pg 480(right)










More Controls

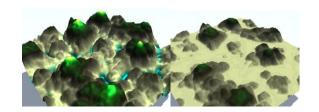
• To create plateaus, add a min function to flatten out high areas

 (\triangle)



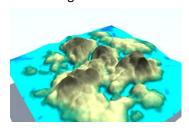
More Controls .

 To create a plain, add a max function to flatten out low areas



More Controls ..

• Multiply by a Guassian filter to limit the mountain range



More Controls ...

 To create valleys, create a lower amplitude and rather smooth terrain to use as the max operator










Ridges

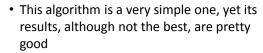
- Quantize a terrain to create ridges
 - Use directly or as the min function
 - -Can also be done as a transfer function that maps f(x)->g(x)





(A)

Fault Line Algorithm



- The technique is not limited to planar height fields, being also applicable to spheres to generate artificial planets
 - -Can also approximate real world terrain features such as escarpments, mesas, and seaside cliffs



Fault Line Algorithm.

- · Start with a planar height field
 - All points have zero height
- · Then select a random line which divides the terrain in two parts
 - The points to one side of the line will have their height displaced upwards
 - The points on the other side will have their heights displaced downwards



 \triangle

 (Δ)



Fault Line Algorithm ..

- · The red points will have their height decreased, whereas the blue points will have their height increased
 - So the terrain has two distinct heights
- · If we keep dividing the terrain can get something that has valleys, mountains and so on




 (Δ)





Fault Line Algorithm Examples



1 iteration

100 iterations

400 iterations

Generating Fault Lines in a Height Field Grid


- Randomly pick two grid points p₁ and p₂
- · Calculate the line between them
- · Go through all the points in the height field and add or subtract an offset value depending on what side of the line they are located
- · Before the next fault is drawn reduce the range of the offset by some amount



Filtering Height Fields

 Height fields generated by this algorithm need to be filtered to look more realistic

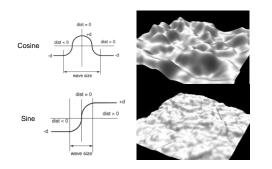
A low pass filter can be used



(A)

(A)

Variations to the Fault Line Algorithm



Part


Particle Deposition

- Simulates volcanic mountain ranges and island systems
 - Drop random particles in a blank grid
 - Determine if the particle's neighboring cells are of a lower height
 - If true, increment the height of the lowest cell
 - Keep checking its surrounding cells for a set number of steps or until it is the lowest height among its surrounding cells
 - If not, increment the height of the current cell



Particle Deposition.






Generated after 5 series of 1000 iterations

HCI

Perlin Noise

 Using a sampling of 2D Perlin Noise provides smooth hills






 (Δ)

Terrain Coloring

 Using a 1D texture map based on the altitude can provide many useful mapping








Terrain Coloring.

• Striped 1D texture map





HCI

Terrain Coloring ..


• Using a 2D texture map provides richer detail, but is independent of the terrain





Terrain Coloring ...

 More advanced coloring is based on altitude and slope





HCI

Rolling Hills

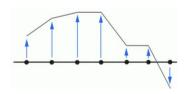
Scaling in one dimension gives smooth rolling hills





Height Fields Issues

• They cannot generate overhangs or caves



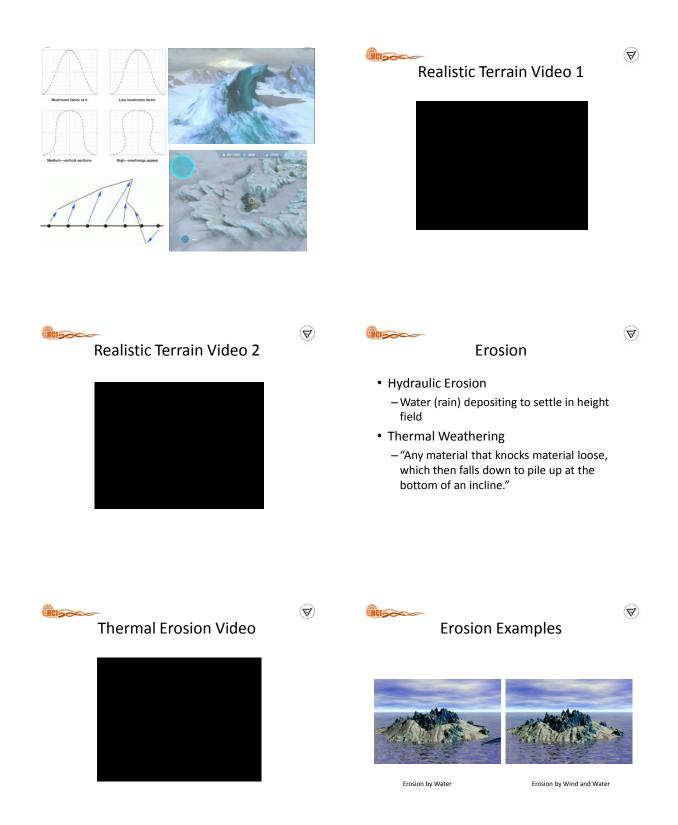


Height Fields Potential Solutions

- "Mushrooming" effects that involve the manipulation of vertex normals
 - -To render height field textures with overhangs
- The game Halo Wars implemented a new type of height field called a vector height field
 - Stored a vector to displace a vertex instead of a height value



 (\triangle)





Hydraulic Erosion Video





(A)

Case Study - Fractal Nature



 (Δ)

(A)



Procedural Fractal Nature

- · Simulate a selection of naturally occurring phenomena into a user friendly tool
- · Provide a set of techniques that can be used for creating realistic terrains for
 - i.e. flight simulators, action and strategy games
- - Generating a realistic random terrain
 - Implement hydraulic and thermal erosion



(A)

 (Δ)

Architecture

- · Developed on Unity 3D game engine
 - Can export the terrain into a file format
- Two visualisation modes:
 - 'Flight Simulator' and 'Free View'







- Evaluate the tool



GUI Overview



Filters menu

Erosion menu


Mesh control menu



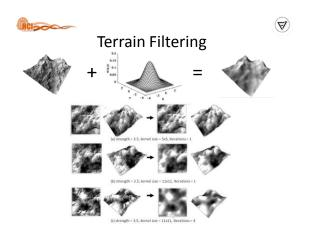
Fractal Turbulence

• Firstly define a terrain based on the Diamond-Square subdivision:

· Next the centre of the selected area is heightened










Thermal Erosion



 (\triangle)

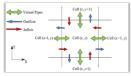
- Thermal erosion effects:
 - Appearance of accentuated slopes
 - Present natural-looking ridges
 - Flat plateaus
 - Where sediment tends to deposit
- Implementation based on (Musgrave et al., 1989), (Jako and Toth, 2011)





Hydraulic Erosion

- Hydraulic erosion refers to the natural process in which the motion of fluids (specifically water) produces mechanical weathering over the soil
 - (Mei et al, 2007), (Anh et al., 2007), (Štava et al., 2008), (Jákó and Tóth, 2011)



Virtual pipes representation (Mei et al, 2007)




(A)

 (Δ)

Rain Simulation & Evaporation

- The rainfall causes the water levels to rise up at random positions
- Water movement by allowing water to escape
 - Approximation of the sediment amount that is to be eroded
- Water evaporation based on environmental heat





Video



Cristea, A., Liarokapis, F. Fractal Nature - Generating Realistic Terrains for Games, Proc. of the 7th International Conference on Games and Virtual Worlds for Serior



Evaluation





- 6 academics with computer graphics/virtual reality background
- 6 industry professionals working in game companies
- Three stage evaluation:
 - GUI exploration
 - Simple flight simulator game
 - Comparison with real landscapes

132

 \triangle

 (Δ)





(a) Low density + heavy erosion comparison (b) Low density + high viscosity comparison

Academics Feedback

- · Improve the visual realism of the terrain
 - More accurate algorithms for hydraulic erosion
 - Making the software open-source
 - Compare these methods with Perlin noise generator
 - Port the implementation (or part of it) on GPUs
 - Implement fluid simulation for the representation of sea, rivers and lakes
 - Stochastic smoothing algorithms to make the landscapes look more realistic



Industry Feedback

- The level of realism quite satisfying and appropriate for the generation of interactive video games
 - Strong similarities with real life landscapes
- All of them stated that the generated terrains cannot be used without manual editing into modern games
 - Larger studios mentioned that they are using similar procedural approaches but then they perform a lot of
 - Independent studios stated that they could use the generated terrain as they are
- More procedural elements such as different types of trees and plants
- Better texturing techniques



Conclusions

- Real terrain data still used in games
 - Very expensive
 - Need a lot of manual editing
- Procedural are getting more and more attention
 - More work is required to make them more realistic



References



- https://www.google.co.uk/#q=ordnance+survey
- http://ned.usgs.gov/ http://en.wikipedia.org/wiki/Digital_elevation_model
- http://wiki.gis.com/wiki/index.php/Contour_line http://wiki.gis.com/wiki/index.php/Digital_Elevation_Model
- http://www.gdcvault.com/play/1277/HALO-WARS-The-Terrain-of
- http://davis.wpi.edu/~matt/courses/fractals/brownian.html http://code.google.com/p/fractalterraingeneration/wiki/Fractional Brownian Motion
- http://www8.cs.umu.se/kurser/TDBD12/HT01/papers/MusgraveTerrain00.pdf
- http://www.lighthouse3d.com/opengl/terrain/index.php3?fault http://www.decarpentier.nl/downloads/InteractivelySynthesizingAndEditingVirtualOutDoorTerrain_report.pdf
- Musgrave, et al. "The Synthesis and Rendering of Eroded Fractal Terrains", Siggraph 1989
- Ebert, David S., Musgrave, F. Kenton, Peachey, Darwyn, Perlin, Ken and Worley, Steve.Texturing and Modeling: A Procedural Approach, 3rd edition. USA. Morgan Kaufman Publishers, 2003









Bibliography

- DeLoura, Mark. Game Programming Gems. Charles River Media, 2002.
- Martz, Paul. "Generating Random Fractal Terrain." Game Programmer. Publisher Robert

Questions

