Kamenka, **Stone Colony**

Explore the unique geological wonders of Kamenka, Stone Colony, where nature's artistry takes the form of captivating rock formations.

GPS: 49°11′04.5″N 16°35′17.1″E

Red hill - lookout point

Capture breathtaking views at Red Hill, a scenic lookout point with panoramic views of Brno.



Maybe Coffee & Bistro

Relish the cozy ambiance at trendy spot where great coffee and food create a perfect blend.



VIDA! - Science Centrum

Ignite your curiosity at interactive space where science comes alive through engaging exhibits.



flavors transport you to Asian culinary delight.

Explore the legacy of Gregor Mendel. Come cel-

Kino Art

Experience cinematic magic at Kino Art, a cultural destination where film enthusiasts gather to enjoy a diverse array of captivating movies.

GPS: 49°12′17.0″N 16°36′08.0″E



Kohoutovice, **City District** Discover the charm of Kohoutovice, a city dis-

and local amenities.

GPS: 49°11′39.6″N 16°32′29.4″E

Tyrš's Orchard

Kino Art

Botanic Bar & Bistro

Charming green space offering a peaceful retreat in the heart of the city.

Gastronomic haven where fresh ingredients

and inventive flavors take center stage.



Holedná Nature Reserve

Explore the beauty of nature at preserved area where biodiversity flourishes.

trict offering a blend of residential tranquility

0.6 km

Hejwi Café

Trendy spot where a laid-back vibe meets ex-

ceptional coffee. Perfect place for relaxation.

Sun-dials

Discover charm of timekeeping with Sun-dials, adding a touch of historical elegance to Brno.

Merhautova Street

Stroll down the stylish Merhautova Street, a bustling thoroughfare lined with shops, cafes, and the energy of urban life.

GPS: 49°12′53.7″N 16°37′36.5″E



Lesná Eco Park – Čertova rokle

Connect with nature at Lesná Eco Park, a green sanctuary with eco-friendly initiatives.



1.3 km

KRÁTKÝ KAFE

Enjoy a short break with a cup of coffee at this cozy spot, perfect for a quick recharge.



Church of Sacred Heart of the Lord

Discover this architectural gem that radiates timeless grace and reverence.



0.6 km

Obřany, City District

Uncover the local charm of Obřany, a city district where history and community spirit intertwine together.

GPS: 49°13′31.8″N 16°39′41.3″E



Duro Singing Rock climbing wall

Elevate your adventure at this dynamic climbing destination full of energy.



Riverside Coffee

Unwind by the water at a soothing spot offering aromatic brews and a relaxing ambiance.



2 km

The former Obřany brick factory

Explore industrial echoes at the Brick Factory, a site blending history with abandoned charm.

beauty of Brno.



Wilson's Forest

Embrace nature, a peaceful oasis inviting relaxation amidst Brno's green surroundings.



A cozy spot where art and coffee create a delightful sensory experience.



1 km

2 km

Park Lužánky Enjoy leisure time in the heart of the city

0.55 km

Pelíšek, Cat Café

Experience feline charm at Pelíšek, where coffee and cats create a unique atmosphere.

Flying Smails



Have you ever walked through Brno and noticed a flying snail graffiti? And if yes, has that happened to you more than once? What if we told you there's 50+ of them in different parts of Brno and also outside of it? As far as we know, the author be-

Our city guide contains 14 chosen snails as well as some tips on activities near them with walking distance in km. Doesn't matter if you prefer to sit down for a coffee or maybe a meal, to go for a walk or to delve into history. We've got you covered.

hind them is unknown, but we can enjoy the sight of them nonetheless.

We want to encourage you to look for these snails all over Brno, not only the ones we've chosen, but also others on your own. Feel free to hunt down as many as you can, add color to snails on the map when you've found them and even add more snails if you find any.



Dobrovského Street

Wander through Dobrovskeho Street, a bustling avenue featuring a mix of shops, eateries, and the vibrant pulse of city life.

GPS: 49°13'03.1"N 16°35'08.9"E



Park Kraví hora, Planetarium

Home to Observatory and Planetarium for celestial adventure. Explore the cosmos.



Pub At Two Friends

A lively venue where locals and visitors gather over a pint in Brno's heart.



Technological Museum

Interactive exhibits bring the evolution of technology to life. Dive into innovation at museum. Step into history at the 10-Z Bunker, an underground relic offering a glimpse into Brno's wartime past.

GPS: 49°11′35.8″N 16°36′16.8″E




Špilberk Castle Park

Find tranquility in Spilberk Castle Park, a historic haven of greenery offering panoramic views





0 km



and outdoor activities.

Savor authentic Italian flavors, a culinary gem where delicious pizzas steal the spotlight.



Church of St. Cyril and Methodius



Anthropos Pavilion

Immerse yourself in cultural exploration at Anthropos Pavilion, where exhibits delve into the rich tapestry of human history.

GPS: 49°11'32.2"N 16°34'01.2"E



Masaryk Grove A serene haven where lush greenery and tran-

quility beckon.

Garden at Střelák Discover a hidden gem at a peaceful retreat

history and diversity.

Anthropos Pavilion Exhibits explore the rich tapestry of human

where beauty blooms amid Brno's cityscape.

Bieblova Street

Navigate the charm of Bieblova Street, a quiet thoroughfare with a distinct local character and architectural allure.

Mendel University Botanical Garden

Explore the beauty of biodiversity at a vibrant

Betlém Restaurant and Brewery

Indulge in culinary delights at Betlém, where

GPS: 49°12′59.3″N 16°36′57.2″E

tapestry of plants and flora.

beer and gastronomy converge.

SNP Square



6

6

0.75 km



Relax in style at urban oasis with unique architectural features providing shade and charm.



where coffee culture and greenery intertwine.

Pay homage to racing legends at the Wall of Famous Racers, a tribute to speed and skils.

Experience the pulse of Brno at SNP Square, bustling hub where history meets modern life.

Cultural hub where film enthusiasts experience

0 km

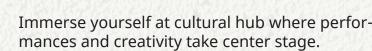


Park Lužánky

Relax in the green oasis of Park Luzanky, a beloved urban park where nature and recreation harmonize.



Mahen's Theatre





Kulkova Street

Experience the local flavor of Kulkova Street, a residential area that embodies the authentic

character of Brno.

GPS: 49°12′43.3″N 16°38′58.8″E

Park Akátky



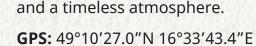
Pizzeria K1

A serene green space inviting relaxation

Marvel at the architectural grace of this church, a historic landmark radiating spiritual charm.

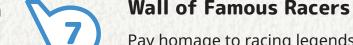
ical stretch adorned with architectural gems

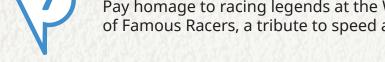
Bítešská Street Discover the allure of Bitesska Street, a histor-

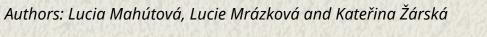


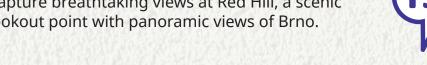


Coffee Trail Garden Embark on a sensory journey, a delightful spot









Ramen Satisfy your noodle cravings. Here, authentic

Letohrádek Mitrovských Castle

Step back in time to historical gem exuding ele-

gance and grace in its architectural splendor.

Mendlovo Square

history, and modern life converge.

GPS: 49°11′21.1″N 16°35′40.3″E

Immerse yourself in the vibrant atmosphere

of Mendlovo Square, a lively hub where culture,

Mendel Museum

ebrate the father of modern genetics.

Pisárky, Bridge

a diverse array of cinematic gems.

Cross the architectural marvel of Pisark Bridge, a picturesque crossing that adds to the scenic

GPS: 49°11′40.9″N 16°34′04.5″E

Café Ernst

Jurkovič's villa

Step into architectural elegance, a historic mas-

terpiece where art nouveau meets charm.

10-Z Bunker

within central Brno.

Bar Super Panda Circus

Moravian Gallery

A vibrant spot where eclectic decor and inventive cocktails create an unforgettable night out.

Museum showcase the fusion of art and func-

tionality. Immerse yourself in creativity.



1.1 km

1 km

Park under the Sails



GPS: 49°12′24.7″N 16°36′24.1″E

at Park Lužánky, a beloved green retreat.



