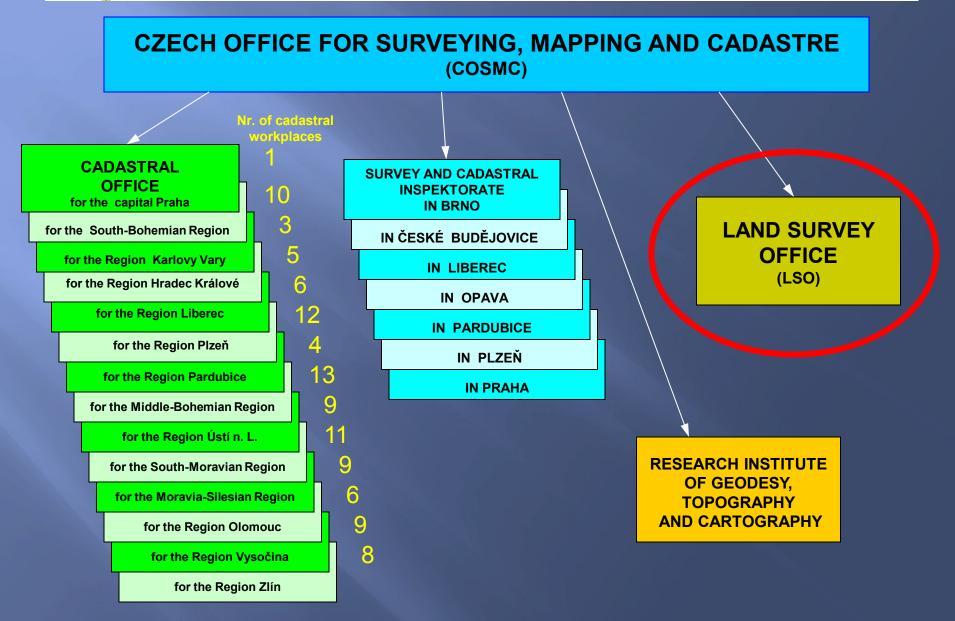


ZEMĚMĚŘICKÝ ÚŘAD

LAND SURVEY OFFICE (LSO)

PRAHA 2010

Organisational chart of the COSMC sector





Land Survey Office

- administrative body for surveying in the Czech Republik
- administration of geodetic control of the Czech republik;
- surveying at the state boundaries;
- administration of ZABAGED[®];
- maintaining of a digital terrain models;
- creation of orthophotographic representation of the Czech republik;
- > production of state map series;
- standardisation of geographical names;


managing of the Central archives of surveying, mapping and cadastre



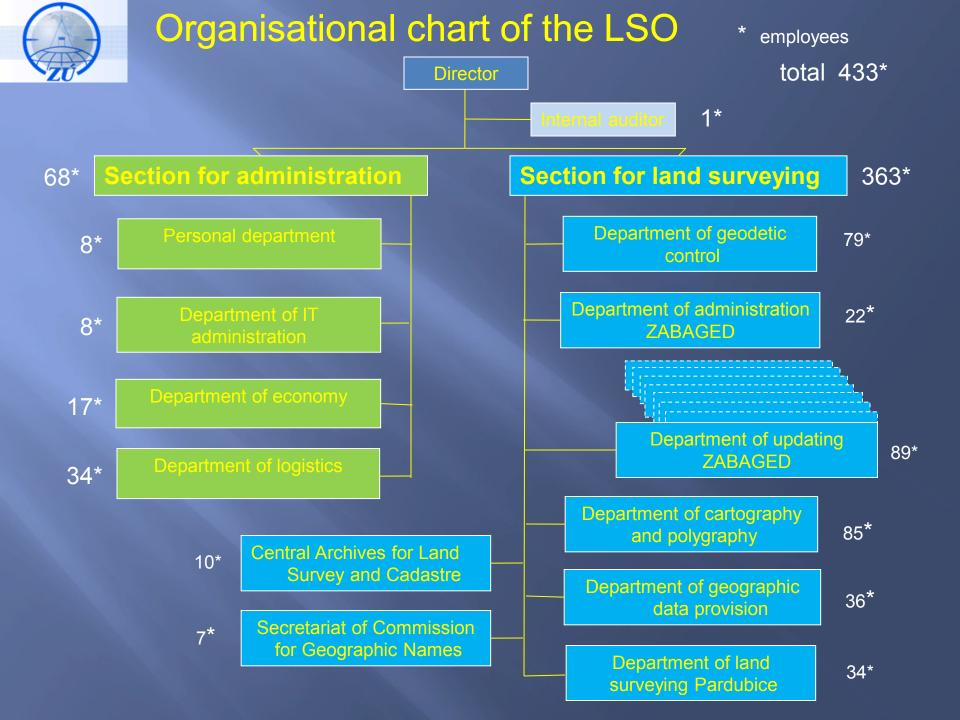


Data extending and services











2004 – organisational changes; till 2005 - period of digitalisation; after 2005 – period of updating and data capture; internal changes - new technologies; reducing of the staff 2004 : 523 2010: 433 (-90 17%); number of users increases; budget LSO: 2009 - 230 mil Kč (8,8 mil €);

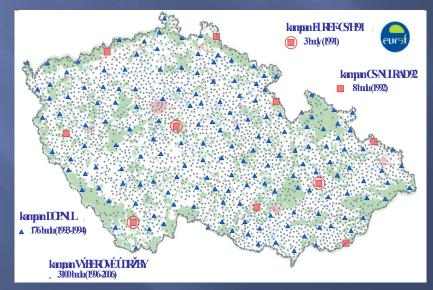
Administration of geodetic control


maintenannce and renewal of reference frame

Geodetic control:

- 28 000 trigonometric points,
- 83 000 leweling points,
 - 500 gravimetric points.

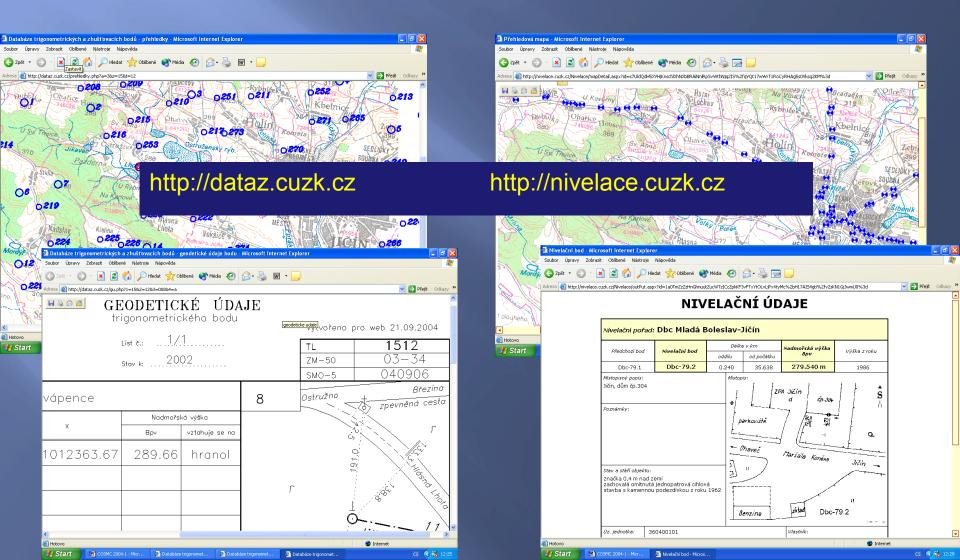
implementing of a dynamic maintenance based on the communication with users – mostly private surveyors







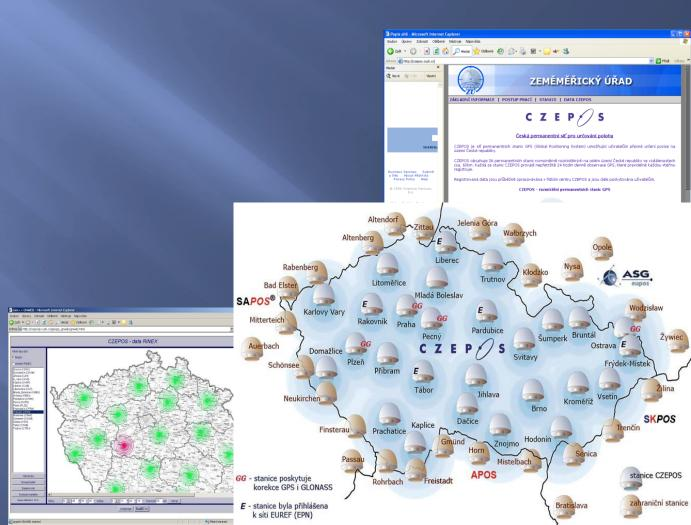
2 databases of trigonometric, levelling and gravimetric control stations published on the Internet, free of charge





CZEPOS - Czech Network

of the Permanent GNSS Stations





Surveying and maintenance of the state boundaries

- Period of transformation and updating of state boundaries documentation from a graphical to a digital form and specifications of positioning coordinates of all break point of the state border,
 - state border documentration administrator
 Ministry of interior,
- processing coordination by the international boundary commissions of neighbour countries.

