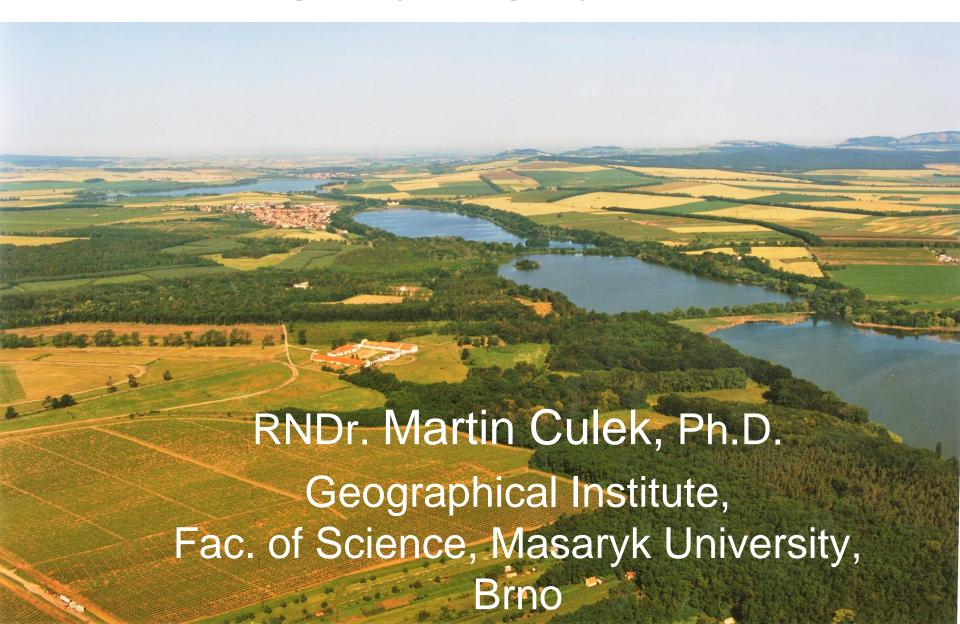
Landscape (shape) evaluation



Why this course?

- 1. Limitations in "pure" Science ...
- 2. Sensitivity to the Nature and Landscape ...
- 3. Values of Landscape for Man and Nations Identity
- 4. Endagerement of Landscapes by Global Changes (Climatical - Vegetational, Production – Industry, Cities, Agriculture ...)


What it is ... Landscape?

- History in the Central Europe: Old German word "Landschaft" – area cultivated by one free small nobleman
- = space visible from one place
- Landscape is a Human phenomenon your understandable area, closer than "Other World" – linked with concept of "Homeland".
- Landscape could be characterized from view of areas:
- Geography view Hierarchy: Elementar Landscape unit "top" (ca 10 m² to 10 ha) – Landscape of the World
- Laic (lay) view: Km² 1000 km² + must include the horizont.
- Political definition of Landscape (European case Landscape Convention, y. 2001): "A Landscape" means part of the territory percieved by the inhabitants, its character is a result of influence of natural and/or human activities, and its interconections.

Views on a Landscape

- Landscape could be characterized from views (views with asterix * are important for Landscape shape evaluation and to Exam):
- Problem task to be solved
- System = structure and its functioning
- Natural environment * mountains, plains, valleys, rocks, vegetation, water
- Biotops, Habitats
- Ekosystems services
- Riches (wealth) changes during centuries
- Artefact *- praehistoric remnants, in Europe medieval, renesance, barocco, 18. cent.
- Ideology * paganian old trees on hills, Monument Valley, rocks, medieval churches
 on hills or with high towers, cross (crucifix) in Landscape, communists cow
 house, a high white hospital in Brno, memorials, ideological billboards.
- Power * "on a Castle and under a Castle", Lednice-Valtice Composed Landscape on southern Moravia of former Liechtenstein manor (dominion)
- Esthetics * out of geographical competence, but important, necessary to try
- Emotions * incl. "impresive Lanscapes" positive or negative (by J. Lőw)
- Spirit of a locality * (genius loci) not visible, connected with history, important persons, extraordinary composition of that Landscape

Not necessary to the exam



Zuma Rock, 350 m high, Nigeria, close the capital Abuja, Seat of Godineses, extreme high genius loci – rock itself + myths, legends, porta to the Capital City.

Structures of the Landscape


- <u>Primal structure</u> natural (geological features, geomorphological (rocks, mountains, valleys ...)
- Secondary structure Landuse (fields, forests, villages ...)
- <u>Tertiary structure</u> limits and intentions of Man, not directly visible in a L. (Territorial planning, protected areas, ...)
- Quartery structure (?) spirit of the place, famous rocks, legends, network of cloisters, visibility of churches ...)
- All the structures are to be used in so called <u>Landscape</u>
 <u>Plan</u> should organize the Landscape so it will <u>preserve</u> its identity for people homeland, <u>help to develop</u> values and beauties.
- Landscape Plan should be part of complex <u>Territorial</u> <u>planning</u>.

History of Interest in the Landscape_1

- Prehistory (til. 5,000 BP) Landscape = part of Humam life, accepted automatically, important Dangerous x created by God
- Oldest Civilizations (after 5,000 years BP) Egypt, India, China, ..., in Europe Antic civilization (after 2,000 y. BP) – first devastations of Landscape, e.g. Cutting of forest => Water Erosion devastation =>
- => Poets: Missing nice deep forests, shade ...,
- Medieval era: Orient (China) Painting in the Moutains evaluation of beauty
- in Europe: Nature = paganic, negative, danger of return to pagany.
- Renaissance (16. Cent. and later): <u>First great change</u>: Parks close to Castles = first use of Landscape as something nice, first paintings of people in a Landscape

Not necessary to the exam

Renaissance, 16. Cent., Villa Lante, Central Italy



Not necessary to the exam


Renaissance, 16. Cent., Bučovice, 35 km east of Brno



History of the interest in the Landscape_1 detail Medieval.

- Early Medieval Age in C. E.: Paganic, holy groves, figures of Goodness, sacral fires, sacrifice
- Czech Republic: first christian population
 Great Moravia, ca 830 AD, but as late as 1092: change
 to widespread christianity = building many churches on
 formerly paganic places
- High medieval ages (13.-15. Cent.): Still fear of return of paganity – no pictures of Nature, no trees in cities.
 City = Holy Place, Place of Human and its God

Paintigs in Mts. — epigonic Lana Brest China - like



History of Interest in the Landscape_2

- <u>Baroque</u> (17-18. Cent.): Parks, widespread painting of Landscapes, try to create <u>Divine Landscape</u> on the Earth.
- End of 18. Cent. (the Enlightenment): beginning of the industrial period Time of second radical change of the "taste" dealing with natural scenery:
- 19. Century: Pragmatism + Industrialization x Romanticism
 favour of Wild Nature, beginning of tourism, climbing
 Mountains. First National Parks (1878 Yellowstone, USA).
- dirty industrial towns → Organizations for making beauty towns and the Landscape – planting parks and trees, alley
- 2nd half of 20. Cent. Landscape protection by law, Landscape Plans, but still great damages, people escape from Countryside to Cities in EU, N. America, Japan abandoned Landscapes.
- 21. Cent. international cooperation, Conventions

Landscape shape is changing mostly quickly.

Also in protected areas. Here some examples from Giant Mts. National park, Northern Czechia

These pictures not necessary to the exam



1920 – tops of Giant Mts., northern Bohemia. Still with meadows, pastures, few bushes, no trees. Foto: Wenzel Pfohl




2006 - agricultural use ended 60 years ago. Spread of spruce trees, bushes of mountain pine. Here in nature reserve, so \pm OK



1937 - Western Giant Mts., after building of mountain road. Parking in the nature. No everything was better.

Foto: Rudolf Slavík



— private cars prohibited, only buses for tourists, or cable car. Being better. Notice spread of woods.



Wenzel Lahmer, 1905, AA

1905 - Almost natural mountain creek, only narrow dirty road. Foto: Wenzel Lahmer



– Though in National Park, the creek and road was industrially changed. Mountain channel, almoust no nature. Bad.



Hans Bönsch, 1929, AA

1929 Former pasture part of village. Notice an absence of trees in open area. Notice the agricultural architecture. Foto Hans Bőnsch



2006 - Almoust only recreational use. Trees spreading and covering everywhere. Only part of area is visible. Change of architecture – types from other mountains in Europe. Bad.



Wenzel Pfohl, •1935, AA

1935 - Main village Špindlerův Mlýn. Beginning of recreational houses buildings, but open space dominates.

Foto Wenzel Pfohl



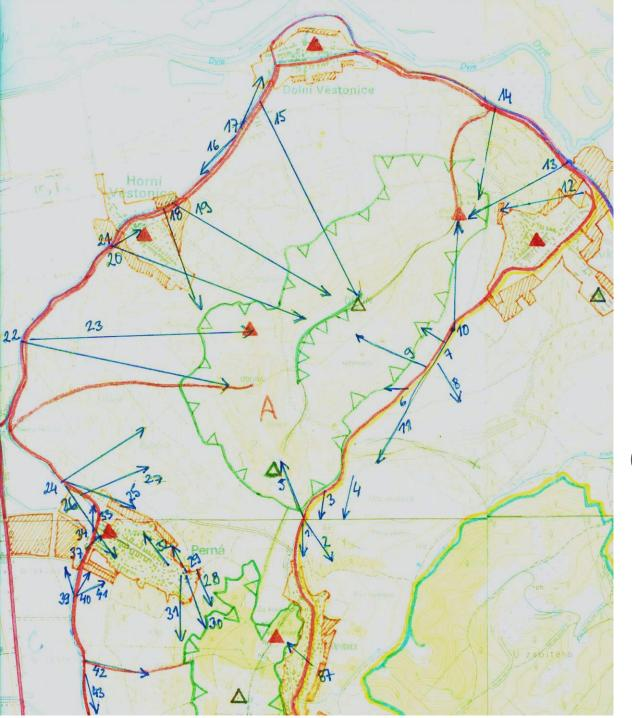
Recreational busines, mass winter ski recreation, blocks of flats. And overgrowing, Landscape not good visible. Mostly bad.



- Former German inhabitation. Žacléř – Rýchory. Foto SOkA Trutnov



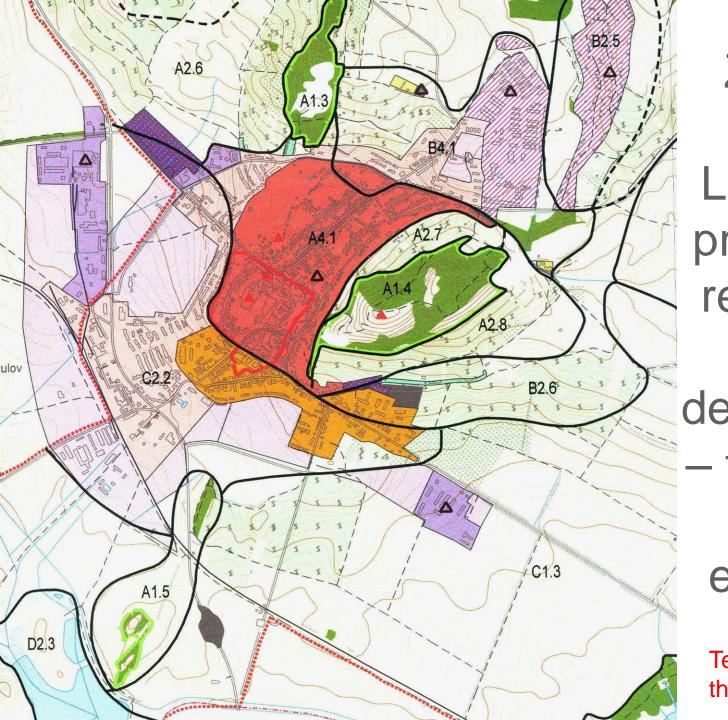
– after WW II. German population was forced to move to Germany. Is it nicely?



Evaluation of Pálava
Landscape protected area

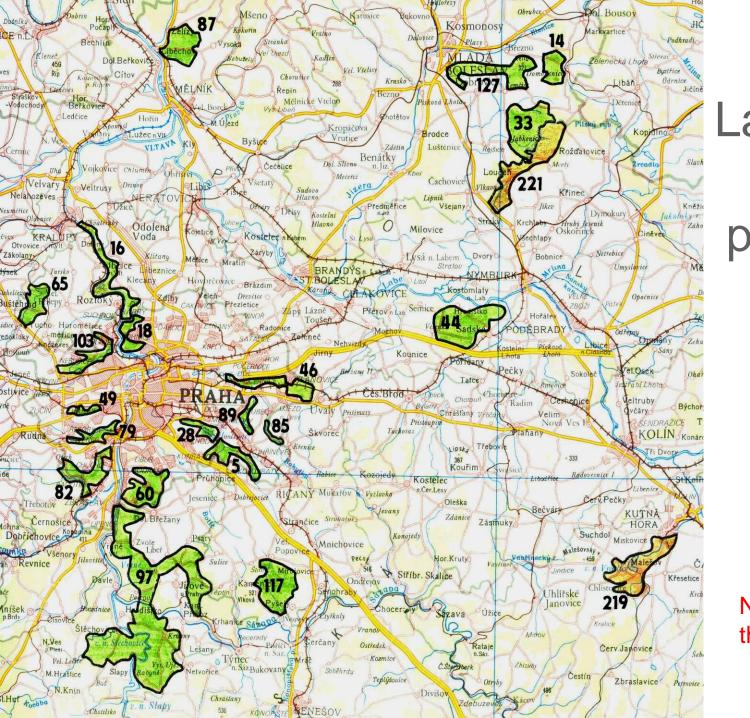
Important dominants and views

Only for seminar work



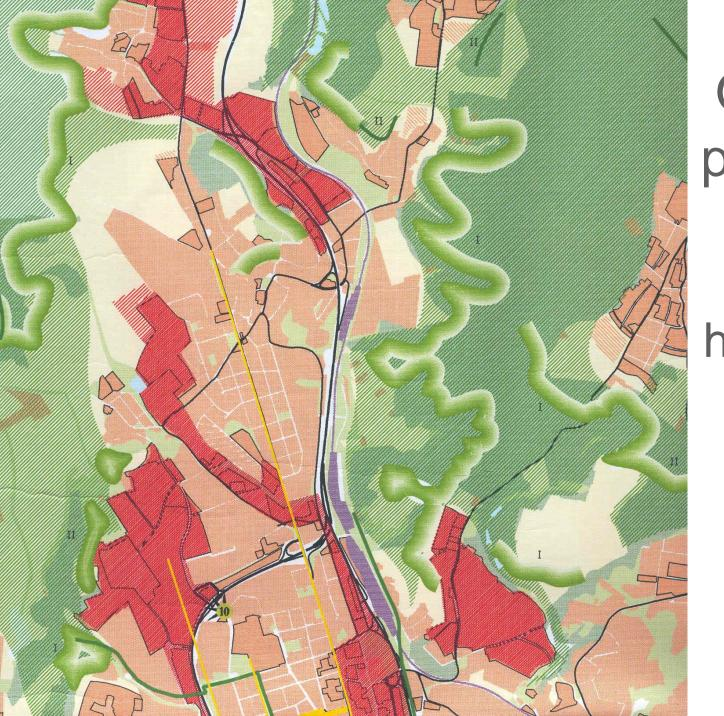
Zones of specific Landscape protection regulations development the goal of this evaluation

Text necessary to the exam



Landscape shape protection areas close to capital Prague

Not necessary to the exam



Old Urban plan of city Brno -"Green horizonts" not to be built up.

Only for seminar work

Mass tourism: Visual pollution.

Prevent this. Local people makes protests.

Venetia, Italy.



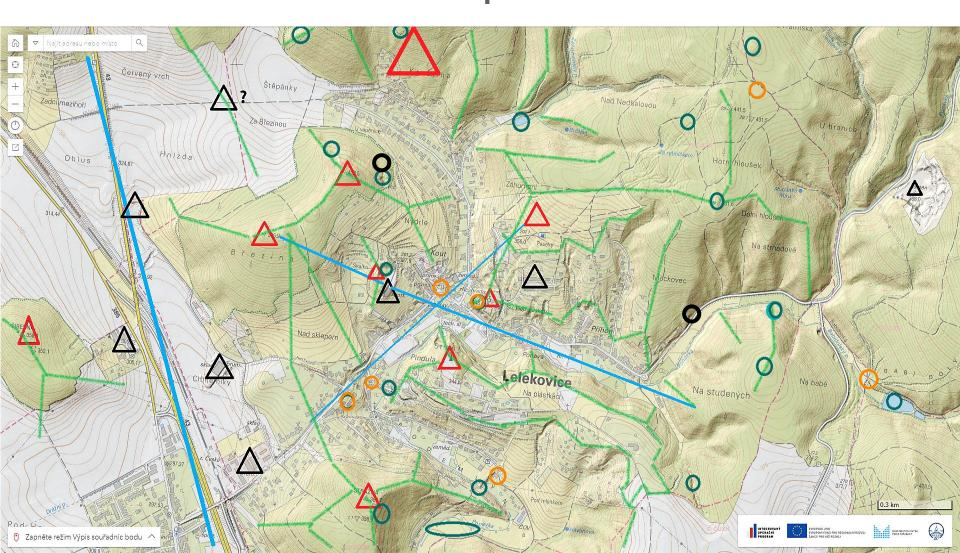
Seminar work Evaluating of the Landscape shape (features)_1

- 1. step: Choosing of your part of Landscape ca 2 4 km²
- 2. Accepting your territory by me, setting up the borders
- 3. Distinguishing of Ladscape dominants positive (hilltops, high rocks, church towers, castles, cloisters, great single tree) and negative (factory chimneys, high agricultural storehouses ...)
- 4. evidence of interesting and important localites –
 natural (more or less positive) and artificial (negative or
 positive). Negative rubbish dump, destroyed buildings,
 terrible localities.

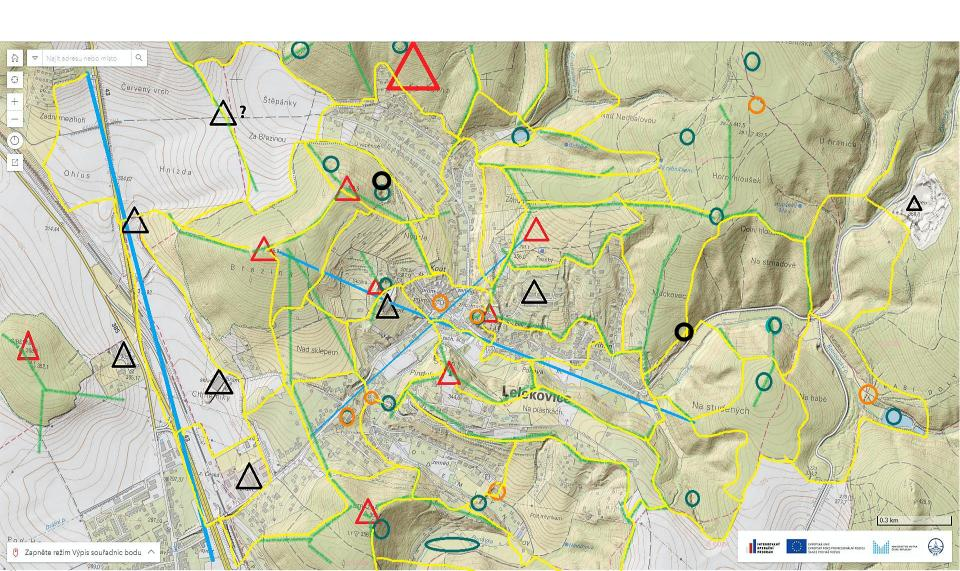
Seminar work_2

- 5. distiguihing of important horizonts = borders of view (mountain crests, border of a forest, windbreaks, border of compact build town ...) – important
- 6. Distinguishing of Landscape unites
- 7. Characterization of the unites text, ca 12 rowes each, especially evaluation of values. Give points 1-5 for nature values and uniqueness, points for cultural–historical values, points for aesthetic values. And make a sum of the points.
- 8. Write your points to each Landscape unite in your final map and give it a specific weak colour.

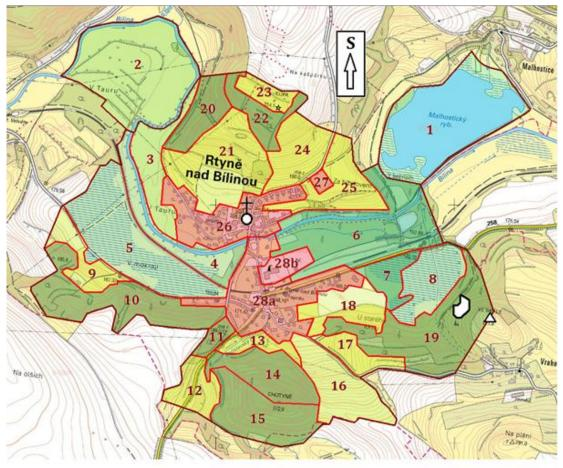
1. Inventory: Distinguishing Landscape dominants, landscape axis, horizonts and important localities




2. Delimitation of elementary Landscape unites (localities)



Example of the map





Thank you for your attention!

 Black and white photo of Krkonoše (Giant) Mts. taken of book:

PAVEL KLIMEŠ (2007): Krajina Krkonoš v proměně století. Veselý výlet, KRNAP.

Author of photographs from 21. Cent. is Ctibor Košťál.